

### **Cambridge International Examinations**

Cambridge International Advanced Subsidiary and Advanced Level

GEOGRAPHY 9696/23

Paper 2 Advanced Physical Options

May/June 2017

**INSERT** 

1 hour 30 minutes

#### **READ THESE INSTRUCTIONS FIRST**

This Insert contains all the Figures and the Photograph referred to in the questions.




Fig. 1 for Question 1

The atmospheric circulation pattern over the Amazon rainforest, South America

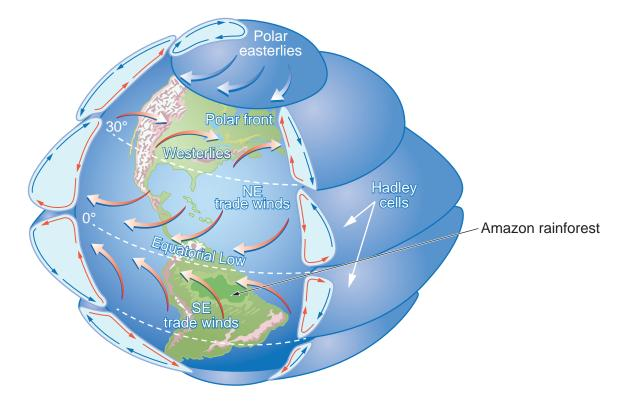


Fig. 2 for Question 3

Risk of damage and threats to the world's coral reefs

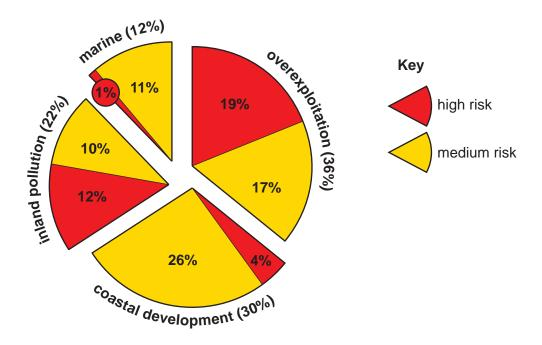



Fig. 3 for Question 6

Tsunami height above average sea level after the Chilean earthquake, September 2015



5

# Photograph A for Question 7 A stream and some desert landforms in the Canyon de Chelly, Arizona, USA



6

## **BLANK PAGE**

7

## **BLANK PAGE**

8

#### **BLANK PAGE**

Permission to reproduce items where third-party owned material protected by copyright is included has been sought and cleared where possible. Every reasonable effort has been made by the publisher (UCLES) to trace copyright holders, but if any items requiring clearance have unwittingly been included, the publisher will be pleased to make amends at the earliest possible opportunity.

To avoid the issue of disclosure of answer-related information to candidates, all copyright acknowledgements are reproduced online in the Cambridge International Examinations Copyright Acknowledgements Booklet. This is produced for each series of examinations and is freely available to download at www.cie.org.uk after the live examination series.

Cambridge International Examinations is part of the Cambridge Assessment Group. Cambridge Assessment is the brand name of University of Cambridge Local Examinations Syndicate (UCLES), which is itself a department of the University of Cambridge.